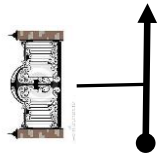
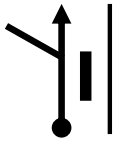

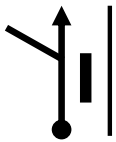
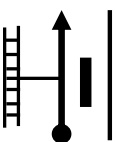
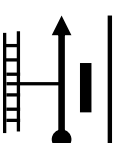
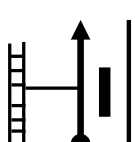


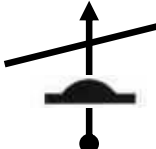


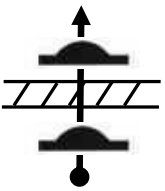
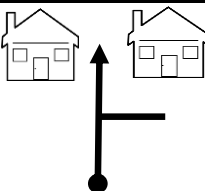
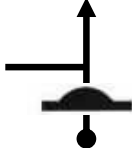
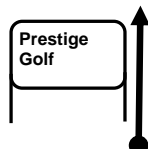
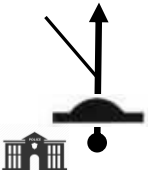
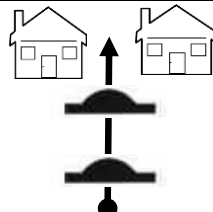
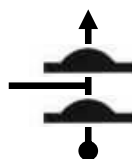
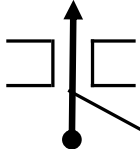
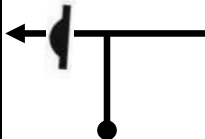


Speed Chart

FROM	TO	SPEED / TIME
00	8.13	Free Zone 60Kmph
8.13	9.61	28
9.61	18.88	31
18.88	24.20	25

ODO Reading	Part Reading	Direction	Information	Information	Speed
					KMPH/Time
0.00			Zero ODO at Hump		Free Zone 60 KMPH
0.54	0.54				
1.08	0.54		Joining Highway NH 7	!!!	
1.40	0.32			!!!	
2.75	1.35				
3.53	0.78			!!!	
4.14	0.61			!!!	

ODO Reading	Part Reading	Direction	Information	Information	Speed
					KMPH/Time
6.08	1.94				
7.13	1.05				
8.11	0.98				
9.39	1.28				
9.61	0.22		Hotel Nandi Upachar on right RTO on left	Take left towards Nandi Hills	28KMPH
10.90	1.29		Railway Level Crossing	!!!	
13.73	2.83		Village Limit Crowded	!!!	

ODO Reading	Part Reading	Direction	Information	Information	Speed
					KMPH/Time
13.87	0.14				
14.75	0.88		Prestige golfshire board on left		
16.97	2.22				
18.35	1.38		Village Limit Starts	!!!	
18.65	0.30				
18.88	0.23			!!!	25 KMPH
19.46	0.58		CROWDED JUNCTION	!!!	